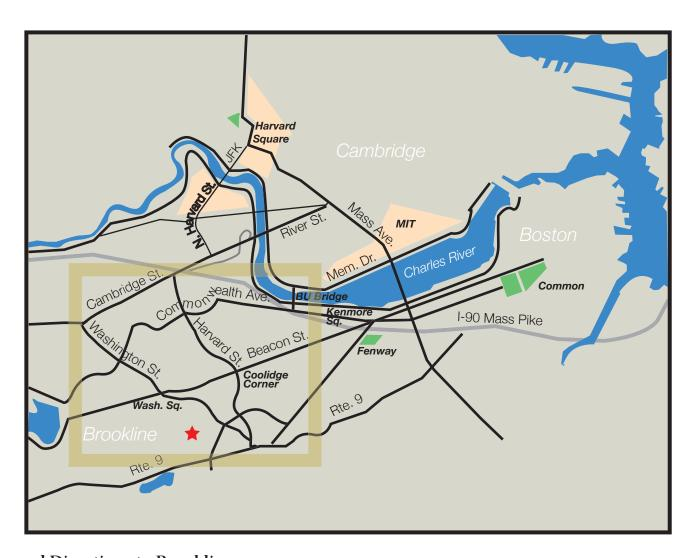
Directions to 40 Stanton Road, Brookline, Mass.



General Directions to Brookline:

From Kenmore Square in Boston (Kenmore Exit from Storrow Drive) Head West on Beacon Street

From the Northwest:

Mass Pike to Allston/Cambridge Exit - take direction towards Allston, turn Left on Harvard Street (at traffic light) after crossing bridge over turnpike.

From Cambridge:

BU Bridge, Right onto Commonwealth Ave., Left onto St. Paul Street or

North Harvard Street (JFK Street in Harvard Square) to Cambridge Street, turn right, then left onto Harvard Street at traffic light after turnpike bridge *or*

Mass Ave. ("Harvard Bridge") into the Back Bay of Boston, then turn Right onto Beacon Street, continue past Kenmore Square.

From the West:

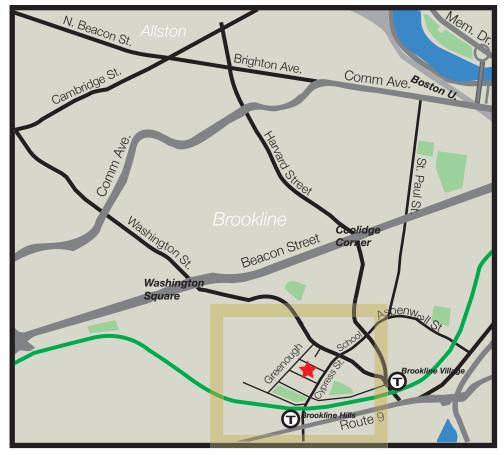
Route 9 East from 128, follow to Cypress Street in Brookline.

Beacon Street from Kenmore Square, turn left on St. Paul Street.

St. Paul Street from Commonwealth Ave., Boston, continue past Beacon Street.

Bear Right onto Aspenwall Street. Aspenwall Street becomes School Street.

Harvard Street from Allston, continue through Coolidge Corner (Beacon Street); turn Right onto School Street.

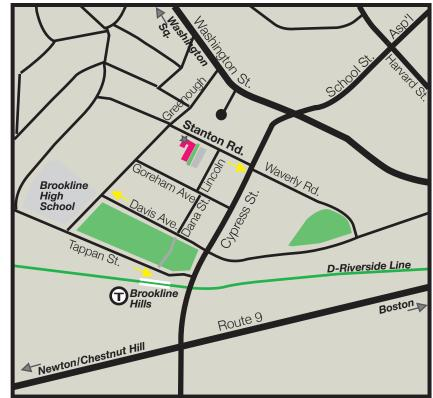


On School Street, next traffic light, turn Right onto Washington Street.

Take second left onto Greenough (Ped Crossing Barrel).

Take first Left onto Stanton, 40 Stanton is front of first large white building on Right.

From Route 9 from the West. After turning onto Cypress Street, turn Left onto Goreham Ave., Follow to end, turn right, then right again onto Stanton Road.



¥ 40 Stanton Road, Brookline

Take the \bigcirc - generally the easiest way to get here: Green Line D-Riverside Train to Brookline Hills, cross park, take Dana Street, then Lincoln Road to Stanton Road; turn Left.